Updated conditions for Asahidake & Tenninkyo are provided by the "Asahidake Trail Keepers" weekly.

## **Asahidake & Tenninkyo Nature Letters**

## Sugatami Trail

At 1.7km, most visitors can hike in an hour

**Asahidake Onsen** 

Trails • Alpine Botanical

Garden • Onsen • Campsite

Old World swallowtail

It's getting cold in Sugatami while the fall comes. Little animals and plants are working hard as always. Insects that seek nectar, and Ezo Chipmunks that eat fruits. So that pollination can be done, fruit can be made, seed can be dispersed, and then flowers bloom. Places you might not usually notice are following the seasons to proceed the cycle of life. Let's take a close look at this tiny world when you visit!



Autumn leaves of Aleutian Avens and Mt. Asahidake



Lingonberry's flower with an ant





Ezo-Oyama-Rindou

(G. t. var. j. f. montana)







Instagram

23 Sep 2023 Follow on social

media!

Iwabukuro (Pennellianthus frutescens)

**Oval-leaved Blueberry** 







Facebook





Asahidake ropeway



Hagoromo Waterfall • Columnar

- Although the Hagoromo waterfall is the highest waterfall in
- Hokkaido, it's rather powerful waterfall but a gorgeous one.
- It raises lives with the flow of the water of the Daisetsuzan.
- The Japanese Crayfish, which is rated as Vulnerable on the
- the water of Daisetsuzan by foot
- bath and hot spring.
- - set in the Parking lot.



Japanese Crayfish

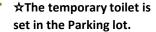
Hagoromo Waterfall

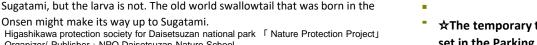


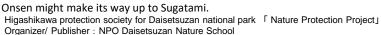


Tenninkyo

- In the chilling fall, please enjoy





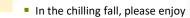



The Onsen is located in 500m below the Sugatami area. Season and ecology are

slightly different here. The adult Old World swallowtail is often seen on the

- ioint Foot bath Onsen

- red list and endemic to Japan, is also living in this water.









Mt. Asahidake from the Onsen





